
Revision H

11.06.20

BEFORE AND AFTER



DFP Figure 10



= 9M HEIGHT LIMIT AT PROPOSED RIDGE POSITION

DFP Figure 13




Revision H

11.06.20

BEFORE



DFP Figure 10



Revision C

04.02.20

AFTER



DFP Figure 11



Revision H

11.06.20

AFTER



DFP Figure 13




Revision H

11.06.20

HEIGHT LIMIT



DFP Figure 12




Revision H

11.06.20

ORIGINAL DA RIDGE HEIGHT



DFP Figure 14



= ORIGINAL DA RIDGE HEIGHT SUBMITTED